





Seasearch Surveys around Carna Island, Loch Sunart

2018, 2019, 2021, 2022

Lin Baldock & Richard Yorke





# Contents

Introduction	3
Methods	
Subtidal survey methods	4
Intertidal survey of Sea Loch Egg Wrack (Ascophyllum nodosum f. mackayi)	5
Eyelash Worm Collection	5
Results	6
Dive survey results	
Scottish Priority Marine Features	25
Intertidal survey of Sea Loch Egg Wrack (Ascophyllum nodosum f. mackayi)	28
Eyelash Worm Collection	32
Gallery of Marine Life Around Carna	33
A window on underwater life in the narrows of Caol Chàrna	34
Acknowledgements	40
References	40

# Appendices

Appendix 1List of taxa recorded from waters around CarnaAppendix 2List of biotopes (habitats) recorded from around Carna



Butterfish (Pholis gunnellus). ©Lin Baldock

## Introduction

This report summarises the findings of dive surveys undertaken by a small group of volunteer Seasearch divers lead by Richard Yorke around the island of Carna at the western end of Loch Sunart in the west of Scotland. Surveys were carried out during October in 2018, 2019, 2021 and 2022. Results of earlier Seasearch surveys are included to provide an over view of the tremendous diversity of the marine species and habitats in the area.

Carna Island is located at the western end of Loch Sunart on the southern side between Ardnamurchan and Morvern and is managed in close collaboration with the owners by the Carna Conservation Initiative<sup>1</sup> with the aim to improve and maintain the economic and ecological sustainability of the island and surrounding communities. The island comprises some 600 acres representing a variety of terrestrial habitats and has almost 8km of shore line ranging from steep, wooded cliffs on the west and northwest sides of the island to sheltered, muddy bays in the southeast. In the past Carna provided a link between Ardnamurchan and Morvern and this is reflected in the names given to the rocky points either side of the little bay at the northernmost tip of the island: Rubha an Aisig Mhòir to the west (Great Point of the Ferry) and Rubha an Aisig Bhig to the east (Little Point of the Ferry). Other names such as Rubha na h' Eaglaise (Point of the Church) north of the present jetty and Coal Achadh Lic the name given to the narrow, fast flowing strip of water between the southwest shore of the island and the mainland (Narrows of the Flagstone Field) indicate the existence of a much larger community of people living on the island in the past, most traces of which are now well hidden by natural regrowth of trees, heather and bog.

In recognition of the rich and diverse marine life Loch Sunart's marine habitats have been designated a Special Area of Conservation (SAC) including the rocky reefs. In 2014 the Scottish government gave the loch Marine Protected Area (MPA) status in order to protect the Flapper Skate (*Dipturus intermedius*). Parts of the loch are recognised as a Site of Special Scientific Interest (SSSI) covering intertidal habitats including rocky shores and very sheltered sites where the rare free-living variant of Egg Wrack (*Ascophyllum nodosum* f. *mackayi*) is found.

In 2015 CAOLAS<sup>2</sup> (Community Association of Lochs and Sounds) was established by local communities to protect and promote the recovery and sustainable use of marine habitat biodiversity in the Sound of Mull, Loch Sunart and the marine coastal waters surrounding the Ardnamurchan and Morvern peninsulas.

Seasearch<sup>3</sup> is a project for volunteer divers and snorkelers collecting information about marine habitats around Britain and Ireland supported by the Marine Conservation Society working in Partnership with the Wildlife Trusts. Data are used to inform decisions about management or regulatory measures to protect marine environments and species. The marine surveys done around Carna by volunteer SCUBA divers using Seasearch techniques have shown that the waters around the island harbour a diverse variety of marine life and include a number of Scottish Priority Marine Features (PMFs). Citizen science and community initiatives such as Seasearch and CAOLAS are becoming increasingly important in recent years in delivering and disseminating accurate and up to date information on marine habitats at a time when few "professional" surveys are being carried out.



Norwegian Topknot (Zeugopterus norvegicus). ©Richard Yorke

<sup>2</sup> <u>https://www.caolas.org/about/</u>

https://www.isleofcarna.co.uk/what-is-cci/

<sup>&</sup>lt;sup>3</sup> <u>https://www.seasearch.org.uk/</u>

## **Methods**

### Subtidal survey methods

Subtidal surveys were carried out around the island of Carna at the west end of Loch Sunart at 45 locations during a week in October in 2018, 2019, 2021 and 2022.

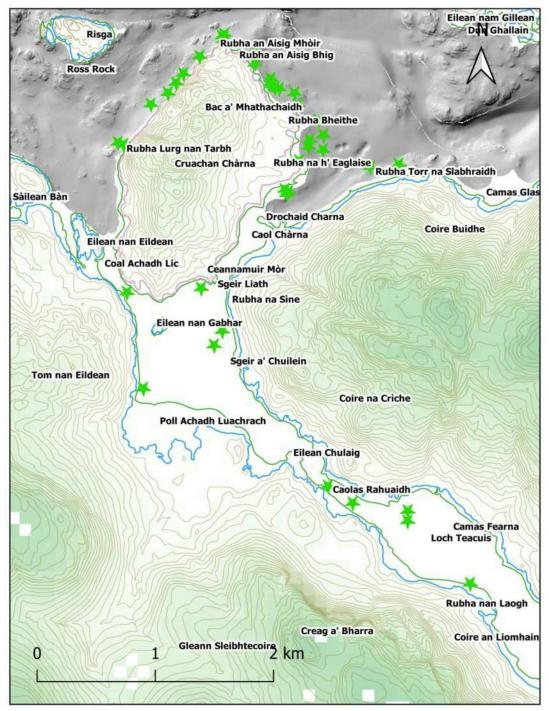


Figure 1 Locations of 45 survey dives October 2018, 2019, 2021, 2022. Contains OS data © Crown copyright and database right 2021.

These four surveys were undertaken by volunteer scuba divers (three of whom are also very experienced professional divers) trained in Seasearch survey techniques (<u>https://www.seasearch.org.uk/record</u>). Seasearch surveyor forms were completed for most of the

sites visited and a large library of photographic images was reviewed to provide additional information on species distributions. Further information on the marine life of the area was examined from other Seasearch surveys especially information provided by Paisley (2018) as well as professional subtidal surveys commissioned by NatureScot<sup>4</sup> notably the survey by Mercer *et al.* (2007) done in 2006. All data were entered to the Marine Recorder database<sup>5</sup> and will in due course become freely available on the National Biodiversity Network Atlas<sup>6</sup> a registered charity, which has supported sharing of biological data in the UK since 2000.

### Intertidal survey of Sea Loch Egg Wrack (Ascophyllum nodosum f. mackayi)

In October 2022 an intertidal survey of the distribution of the Sea Loch Egg Wrack (also known as Crofter's Wig) was made. This internationally rare seaweed is a Scottish PMF and the Loch Sunart SSSI has been in part designated to protect it. The survey was conducted during low water on 9th October 2022. The extent of the area dominated by the seaweed was mapped by walking round the patches using a handheld GPS unit recording at 2s intervals. Tracks were uploaded to a GIS<sup>7</sup> and polygons derived from the GPS tracks allowed area estimates to be made for each site. The mapping data were supplemented by photographic panoramas and sketches of each bay where the seaweed was recorded providing an estimate of the density distribution of the seaweed in the patches.



Surveyor walking the boundary of a patch of Sea Loch Egg Wrack (pale yellow in colour) in the sheltered bay just north of Rubha na h' Eaglaise, east shore of Carna. ©Richard Yorke.

## **Eyelash Worm Collection**

In 2019 samples of the Eyelash Worm *Myxicola* (a sabellid polychaete) were collected from two sites with soft, muddy sediment for gene sequencing and morphological study. Samples were dissected from the tubes and material carefully preserved immediately after collection and before dispatch. This was in support of a review of two of the UK species of the Eyelash Worm by Teresa Darbyshire (Amgueddfa Cymru<sup>8</sup>, National Museum Wales). Permission to gather material from the Loch Sunart SAC had been obtained prior to collection.

<sup>&</sup>lt;sup>4</sup> <u>https://www.nature.scot/</u>

<sup>&</sup>lt;sup>5</sup> <u>https://jncc.gov.uk/our-work/marine-recorder/</u>

<sup>&</sup>lt;sup>b</sup> <u>https://nbnatlas.org/</u>

<sup>&</sup>lt;sup>7</sup> https://www.ggis.org

<sup>&</sup>lt;sup>8</sup> https://museum.wales/

## **Results**

## **Dive survey results**

The 45 sites surveyed produced a list of over 375 taxa from over 2,750 individual records. The records included a number of Scottish Priority Marine Features (PMFs), both habitats and species, and these are listed below together with the JNCC Marine Habitat Classification<sup>9</sup> scheme code. The full list of taxa for all dive surveys conducted around Carna is 374 (Appendix 1) with a total of over 4,300 records, half of these accounted for by some 40 taxa. 143 species were represented by only one or two occurrences in the whole data set. The most frequently recorded species was the Common Starfish (*Asterias rubens*) with 126 reports with the next top ten species listed below, four of them echinoderms which are very much a feature of the fauna of Loch Sunart:

Species	Vernacular name	Count	Species	Vernacular name	Count
Echinus esculentus	Edible Sea Urchin	101	Antedon bifida	Feather Star	74
Liocarcinus depurator	Harbour Crab	88	Crossaster papposus	Common Sunstar	74
Munida rugosa	Long-clawed Squat Lobster	85	Pagurus bernhardus	Common Hermit Crab	69
Ascidiella aspersa	A sea squirt	82	Spirobranchus sp	Keelworms	69
Cerianthus Ilovdii	Burrowing anemone	80	Marthasterias glacialis	Spiny Starfish	64

The ten most common species recorded by divers around Carna.

Around the island 69 different biotopes (habitats) were recognised giving an indication of the diversity of subtidal habitats present (Appendix 2). The six most commonly recorded ones were as follows:

Biotope description	Biotope code	Count
Cerianthus Iloydii and other burrowing anemones in circalittoral muddy mixed sediment	SS.SMx.CMx.ClloMx	21
Seapens, including <i>Funiculina quadrangularis</i> , and burrowing megafauna in undisturbed circalittoral fine mud	SS.SMu.CFiMu.SpnMeg.Fun	18
Virgularia mirabilis and Ophiura spp. with Pecten maximus, hydroids and ascidians on circalittoral sandy or shelly mud with stones	SS.SMu.CSaMu.VirOphPmax.HAs	18
Ophiothrix fragilis and/or Ophiocomina nigra brittlestar beds on sublittoral mixed sediment	SS.SMx.CMx.OphMx	18
Laminaria saccharina and Chorda filum on sheltered upper infralittoral muddy sediment	SS.SMp.KSwSS.LsacCho	11
Seapens, including <i>Funiculina quadrangularis</i> , and burrowing megafauna in undisturbed circalittoral fine mud	SS.SMu.CFiMu.SpnMeg.Fun	18

The six most frequently recorded biotopes around Carna Island.

#### Scottish Priority Habitats (seven recorded)

- Seapens and burrowing megafauna in circalittoral fine mud (**SS.SMu.CFiMu.SpnMeg**) component spp include Tall seapen *Funiculina quadrangularis,* Fireworks Anemone *Pachycerianthus multiplicatus* (18 records).
- Sea loch egg wrack beds: *Ascophyllum nodosum* ecad *mackaii* beds on extremely sheltered mid-eulittoral mixed substrata (LR.LLR.FVS.Ascmac). The distribution of this habitat around Carna has been described above.
- Northern sea fan and sponge communities' *Caryophyllia smithii* and *Swiftia pallida* on circalittoral rock (**CR.MCR.EcCr.CarSwi**) (six records)
- *Limaria hians* beds in tide-swept sublittoral muddy mixed sediment (**SS.SMx.IMx.Lim**) (seven records)
- Maerl beds (SS.SMp.Mrl) (two records)
- Various kelp and seaweed biotopes (not mapped) including *Laminaria hyperborea* on tideswept infralittoral mixed substrata (**IR.MIR.KR.LhypTX**)

<sup>&</sup>lt;sup>9</sup> <u>https://mhc.jncc.gov.uk/</u>

• Serpula vermicularis reefs on very sheltered circalittoral muddy sand - (SS.SBR.PoR.Ser).

#### Scottish Priority Species (seven recorded) Low or limited mobility priority species

- Northern Seafan Swiftia pallida (eight records)
- Northern Feather Star Leptometra celtica (23 records)
- Heart Cockle *Glossus humanus* (one record)
- Ocean Quahog/Islandic Cyprine Arctica islandica (5 records)

#### Mobile Priority species

- Atlantic Cod *Gadhus morhua* (two records)
- Sand Goby *Pomatoschistus minutus* (Scottish populations are considered globally important), probably two species including *P. lozanoi* (48 records)
- Flapper Skate *Dipturus intermedius* (one juvenile fish)



Juvenile Flapper Skate (*Dipturus intermedius*) (wing span ~ 20cm) northeast Carna. ©Lin Baldock



Painted Gobies (Pomatochistus pictus). ©George Brown

**Biotope**: Seapens, including *Funiculina quadrangularis*, and burrowing megafauna in undisturbed circalittoral fine mud **SS.SMu.CFiMu.SpnMeg.Fun.** 




Tall Seapens (*Funiculina quadrangularis*) east Carna. ©Richard Yorke

This Scottish PMF habitat is widespread around Carna in very soft, muddy sediments in water depths greater than about 25m, especially on the northeast and east side of the island and around Bo Crithian in the southwest. The one record from inner Loch Teacuis is not a good example of this biotope. The habitat usually also includes scattered examples of the Fireworks Anemone (*Pachycerianthus multiplicatus*). A site dived in outer Loch Teacuis in search of the Tall Seapen had very silty coarse shell fragments and pebbles, sediment unsuitable for this species.



Phosphorescent Seapen (*Pennatula phosphorea*) Bo Crithian. ©Lin Baldock



Fireworks Anemone (Pachycerinathus mutiplicatus) northeast Carna. ©Lin Baldock

Several records for the Spotted Dragonet (*Callionymus maculatus*) were made from this muddy habitat. This fish was thought to be a deep water, offshore species but recent Seasearch records in particular have shown that it occurs regularly in this habitat in Scottish sea lochs at depths of 25m or less where there is suitable soft sediment. All 50 records from Scottish sea lochs for this species have been made by Seasearch divers with over a third of these from the waters around Carna.



Immature male Spotted Dragonet (*Callionymus maculatus*) showing characteristic pinkish tinge and spangled speckles on the pectoral and pelvic fins. ©Lin Baldock



Female Spotted Dragonet (*Callionymus maculatus*) with unspeckled pectoral and pelvic fins ©Lin Baldock

The Norway Goby (*Pomatoschistus norvegicus*) also occurs in this habitat. This is another small fish which was previously thought to be confined to offshore, muddy sites until recently with Seasearchers recording the species regularly in Scottish sea lochs at relatively shallow water depths. There are two records from Loch Teacuis.



Norway Goby (Pomatoschistus norvegicus) - Inner Loch Teacuis. ©Lin Baldock

Another fish common in the burrowed mud habitat is Fries's Goby (*Lesueurigobius friesii*) which makes its own burrows in the mud and can be tricky to photograph as it skips out of site into a burrow in the gloom.



Fries's Goby (*Lesueurigobius friesii*) on muddy sediment, northeast Carna. **Left**: an emaciated fish at the mouth of its burrow. **Right**: a male fish in good condition. Both images ©Richard Yorke.



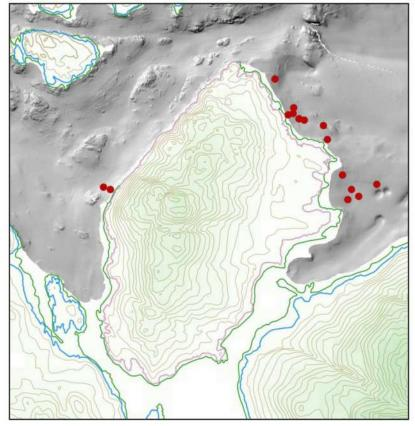
Phosphorescent Seapens (*Pennatula phorphorea*) in burrowed mud northeast Carna ©Lucy Kay

Tall Seapen (Funiculina angularis) and Phosphorescent Seapen (Pennatula phosphorea) with a Common Sunstar (Crossaster papposus) in burrowed mud northeast Carna ©Lucy Kay





Angular Crab (Goneplax rhomboides) on burrowed mud. Northeast Carna. ©George Brown



Distribution of seapens and burrowing megafauna biotope around Carna. Contains OS data © Crown copyright and database right 2021. Contains public sector information, licensed under the Open Government Licence v3.0, from the Maritime and Coastguard Agency. Not to be used for navigation.

#### **Coarse Sediment Biotopes**

**Biotope:** *Virgularia mirabilis* and *Ophiura* spp. with *Pecten maximus*, hydroids and ascidians on circalittoral sandy or shelly mud with stones **SS.SMu.CSaMu.VirOphPmax.Has** 

This is a particularly diverse habitat round Carna occurring in water depths of less than about 20m above the seapens and burrowing megafauna biotope. This habitat often includes many Northern Feather Stars (*Leptometra celtica*) which is a Scottish PMF most often found at depths greater than 40m but occurring in sea lochs at much shallower depths, typically about 18-20m in Loch Sunart. The densest populations of this feather star occur in a narrow band at these depths along the northeast and northwest shore of Carna. Off Carna Jetty this habitat forms a mosaic with loose mats of the red seaweed *Phylophora crispa*, but in the absence of the Northern Feather Stars.



Left: Juvenile Grey Gurnard (*Eutrigla gurnardus*) ©George Brown Right: Two-spotted Clingfish (*Diplecogaster bimaculata*). ©Richard Yorke



Northern Feather Star (*Leptometra celtica*) ©Lin Baldock

The Slender Seapen (*Virgularia mirabilis*) which characterises this habitat is only ever rare around Carna in these mixed sediments.



Juvenile Sunstar (*Crossaster papposus*), brittlestars (*Ophiura albida*) and Red Sea Fingers (*Alcyonium glomeratum*). ©Lin Baldock



Slender Seapen. (*Virgularia mirabilis*) ©Lin Baldock

The habitat also includes several other rarely recorded species such as Jeffreys's Goby (*Buenia jeffreysii*) another fish once thought to be confined to deep water habitats but 30 of 32 inshore records from Scottish sea lochs made by Seasearch divers show it widely distributed in this rather silty, mixed sediment habitat.



Jeffreys's Goby (*Buenia jeffreysii*), west Carna. ©Richard Yorke

Both species of *Lebetus* goby have been recorded here. The Diminutive Goby (*Lebetus scorpioides*) with five records and Guillet's Goby (*Lebetus guilleti*), the smallest fish on the UK list, on one occasion off Carna Jetty.



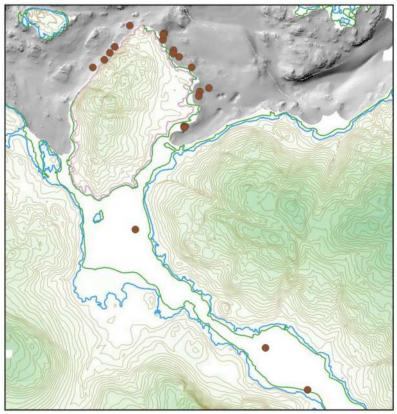
Left: Diminutive Goby (*Lebetus scorpioides*), northwest Carna. **Right** Guillet's Goby (*Lebetus guilleti*), under a small pebble, Carna Jetty. ©Lin Baldock



Northern Feather Stars (Leptometra celtica) on silty, bedrock reef, northwest Carna. ©Lin Baldock



Northern Feather Stars (*Leptometra celtica*) on mixed sediment with stones, northeast Carna. ©Lucy Kay



Hydroids and ascidians on circalittoral sandy or shelly mud with stones biotope Contains OS data © Crown copyright and database right 2021. Contains public sector information, licensed under the Open Government Licence v3.0, from the Maritime and Coastguard Agency. Not to be used for navigation



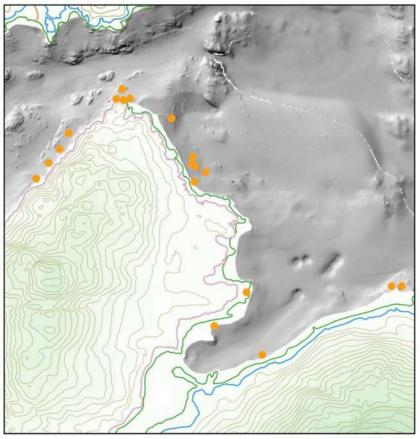
A group of sea squirts on stones, northeast Carna. ©George Brown 1: Fluted Sea Squirt (*Ascidiella aspersa*), 2: *Pyura microcosmus*, 3: Gas Mantle Sea Squirt (*Corella parallelogramma*), 4: *Ascidiella scabra.* 

**Biotope:** *Cerianthus lloydii* and other burrowing anemones in circalittoral muddy mixed sediment **SS.SMx.CMx.ClioMx** mosaic with above

This is a widely distributed habitat around Carna supporting quite a diverse fauna and occurring as a mosaic with other mixed sediment habitats from depths of about 15m.



Burrowing anemones in mixed muddy sediment - west Carna. ©Lin Baldock



Distribution of Burrowing anemones in mixed muddy sediment biotope around Carna Contains OS data © Crown copyright and database right 2021. Contains public sector information, licensed under the Open Government Licence v3.0, from the Maritime and Coastguard Agency. Not to be used for navigation

**Biotope**: *Antedon* spp., solitary ascidians and fine hydroids on sheltered circalittoral rock CR.LCR.BrAs.AntAsH

This biotope again harbours a diversity of species and occurs in a mosaic of habitats with **SS.SMu.CSaMu.VirOphPmax.Has** and brittle star beds (**SS.SMx.CMx.OphMx**) especially off the northeast and northwest shores of Carna from water depths of less than about 18m. It is characterised by a selection of large, solitary tunicates (*Ascidia mentula, A. virginea, Ascidiella aspersa* and *A. scabra*) which take advantage of the cobbles and small boulders. Crustacea are common especially the Long-clawed Squat Lobster (*Munida rugosa*), with the occasional the Angular Crab (*Goneplax rhomboides*) and lobster (*Homarus gammarus*). The feather star *Antedon petasus* occurs regularly as scattered individuals throughout this habitat with the smaller *A. bifida* more often on cobbles and boulders at shallower depths.



Tunicate dominated cobbles in mixed sediment west Carna. ©Lin Baldock



Displaying male Long-clawed Squat Lobsters (*Munida rugosa*). ©Lin Baldock This behaviour was noted on several occasions in 2022. The females are known to carry eggs between November and May.



Left: Untidy looking group of Antedon bifida ©l

a **Right**: the neat appearance of *Antedon petasus* ©Lin Baldock

**Biotope:** Ophiothrix fragilis and/or Ophiocomina nigra brittlestar beds on sublittoral mixed sediment SS.SMx.CMx.OphMx

There are scattered patches of brittlestar beds on mixed sediment around northeast and northwest Carna and very dense populations on sediment among the boulders and cobbles in Caol Chàrna and Caolas Rahuaidh, the narrows at the entrance to Loch Teacuis. These animals tend to have a smothering effect on other fauna so the patches give the impression of being less diverse compared with some other sediment communities around the island.



Left: *Ophiocomina nigra* – Caol Chàrna ©Lin Baldock

Right: Ophiothrix fragilis – Caolas Rahuaidh ©George Brown



Short-spined Sea Scorpion (*Myoxocephalus scorpius*) in a brittle star bed (*Ophiothrix fragilis*), northeast Carna. ©Lin Baldock

#### Serpulid Aggregations

Reefs formed by the Organ Pipe Worm (*Serpula vermicularis*) were found in Loch Teacuis and reported to be well established in 2006 by Mercer et al. (2007). Since then the reefs have disappeared. Two dives were carried out in Loch Teacuis in October 2022 to fill in gaps in a survey for these aggregations done earlier in the year. Only very small clumps of worm tubes were found in the intertidal fringe. These all had fronds of Sugar Kelp attached and appeared to be rafted by the seaweed in the shallow water where wave action is most severe.



Small aggregations of Organ Pipe Worm attached to pebbles. Left: with juvenile Sugar Kelp fronds attached and tangled with Mermaid's Tresses. ©Richard Yorke Right: tangled in the hold fast of a large Sugar Kelp frond. ©Lin Baldock



Entrance to Loch Teacuis. ©Richard Yorke

#### Biotope: Maerl SS.SMp.Mrl

Maerl bed habitat is a Scottish PMF which has been recorded in the narrows (Caol Achadh Lic) between southwest Carna and the mainland. The maerl growth is not a very well developed here but accumulations of up to 10% live maerl occur between the large boulders beneath the kelp.



Live maerl fragments among broken shell. ©Lin Baldock



Accumulations of live maerl mixed in gravel of dead maerl and shell - Caol Achadh Lic. ©Lin Baldock

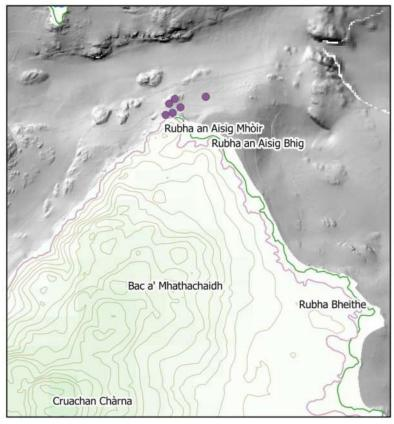
**Biotope:** *Limaria hians* beds in tide-swept sublittoral muddy mixed sediment **SS.SMx.IMx.Lim** Flame Shell beds are another Scottish PMF and dense populations have been recorded at depths of 20-25m at high energy sites around the north end of Carna on clean gravel and coarse sediment of dead shell exposed to strong tidal streams.



A Flame Shell "nest" of dead shell and shell fragments bound together by byssus threads. North Carna. ©Lin Baldock



A small Flame Shell (*Limaria hians*). Larger individuals are usually a rich orange colour. North Carna. ©George Brown.



Records for Flame Shell beds – north Carna.

Contains OS data © Crown copyright and database right 2021. Contains public sector information, licensed under the Open Government Licence v3.0, from the Maritime and Coastguard Agency. Not to be used for navigation.

#### **Infralittoral Seaweed Dominated Habitats**

Very few algal records were made during any of the October surveys but there is a fringe of a variety of kelp habitats all around the island especially on bedrock and large boulders in shallow water (<5m). On the sheltered northeast and east sides of the island this habitat is dominated by Sugar Kelp (*Saccharina latissima*) with an understory of a few species of red algae and the sea squirts *Ascidia mentula* and *Ascidiella aspersa* (**Biotope**: *Saccharina latissima* forest on very sheltered upper infralitoral rock IR.LIR.K.Slat.Ft). It is noteworthy that the non-native filamentous red seaweed Siphoned Japan Weed (*Dasysiphonia japonica*) is very common in this habitat and on the muddy, stony sediments below the kelp where it occurs all around the island.



Left: Non-native Siphoned Japan Weed (*Dasysiphonia japonica*) ©Lin Baldock Right: Sugar Kelp (*Saccharina latissima*) and Mermaid's Tresses (*Chorda filum*) died back in autumn. ©Richard Yorke

On the northeast side of Carna there is often a dense stand of Mermaid's Tresses (*Chorda filum*) which dies back in the early autumn, while the north point of the island supports dense stands of kelp with a sparse understory of red algae and urchin-grazed faunal turfs. A narrow fringe of sparser kelp forest occurs on the west side of the island on the bedrock and boulder slopes there. The tidal rapids of Caol Achdah Lic and Caolas Rahuaidh have stands of Forest Kelp park (*Laminaria hyperborea*) with Oar Weed (*Laminaria digitata*) on the shallowest bedrock and boulders.



Kelp park north Carna. In part *Laminaria hyperborea* on moderately exposed vertical rock. IR.MIR.KR.LhypVt. ©Lin Baldock

**Biotope**: Loose-lying mats of *Phyllophora crispa* on infralittoral muddy sediment **S.SMp.KSwSS.Pcri** The sediment seabed off Carna Jetty includes patches of loose lying red weed Sandy Leaf Bearer (*Phyllophora crispa*) interspersed with mats of the *Trailliella* phase of (*Bonnemaisonia hamifera*).



Mats of the *Trailliella* phase of Bonnemaison's Hook Weed with three Poor Cod (*Trisopterus minutus*). Carna Jetty. ©Lin Baldock



Loose-lying fronds of the red seaweed Sandy Leaf Bearer (*Phyllophora crispa*) among pebbles and mixed sediment – Carna Jetty. ©Lin Baldock


#### Biotope: Mats of Trailliella on infralittoral muddy gravel. SS.SMp.KSwSS.Tra


This biotope is widely distributed around northeast and eastern sheltered shores of Carna and Loch Teacuis in water depths of less than about 10m. The associated fauna does not seem to be at all diverse, probably because of the swamping effect of the seaweed mat.



Extensive mats of the *Trailliella* phase of *Bonnemaisonia hamifera.* Southeast Carna. ©Lucy Kay

Extensive mats of the *Trailliella* phase of *Bonnemaisonia hamifera* with a Spiny Starfish (*Marthasterias glacialis*). Northeast Carna. ©Lucy Kay





Extensive mats of the *Trailliella* phase of *Bonnemaisonia hamifera* with the Spoonworm *Amalosoma eddystonense* (the grey Y-shape centre image). Northeast Carna. ©Lucy Kay

## **Scottish Priority Marine Features**

**Heart Cockle (***Glossus humanus***).** A single valve of this rare bivalve mollusc was found in outer Loch Teacuis on mixed, muddy, stony sediment in October 2022. There are a dozen likely records for this very rare species from around Scotland and the Isle of Man. Its relatively delicate, light weight shell and preferred habitat in soft, muddy sediments makes it highly vulnerable to fishing using bottom towed gear.



Left: Heart Cockle (*Glossus humanus*) - outer Loch Teacuis. ©Lin Baldock Right: Ocean Quahog/Islandic Cyprine (*Arctica islandica*) – northeast Carna. ©George Brown

**Ocean Quahog (Islandic Cyprine) (***Arctica islandica***).** This is thought to be one of the longest living molluscs with one reported to be over 500 years old. There are seven records for this bivalve around Carna all on the muddy, sandy sediments on the east side with several off Carna Jetty and one from Loch Teacuis. No more than one or two live individuals are ever seen on any one dive.

**Northern Sea Fan (Swiftia pallida)** There are six records for this characterising species for the Scottish PMF broad habitat Northern Sea Fan and sponge communities along the west side of Carna.

**Biotope**: Caryophyllia smithii, Swiftia pallida and Alcyonium glomeratum on wave-sheltered circalittoral rock (CR.MCR.EcCr.CarSwi.Aglo).



Northern Sea Fan & Devonshire Cup Corals West Carna ©George Brown

**Sand Goby** *Pomatoschistus minutus*. This goby has been designated a PMF because the Scottish populations are considered globally important. It is a common species around Carna, particularly on the sandy sediments on the east side of the island in water depths of 10-20m especially off the jetty. It is very likely that the populations are a mix between this species and the very similar *P. lozanoi*. As yet no good distinguishing characters to separate these two species in the field have been found.



Sand Goby (*Pomatoschistus* sp) (**left**) south of Rubha na h' Eaglaise (**right**) off Carna Jetty ©Lin Baldock

#### **Some Species Associations**



Rhopalomenia aglaopheniae is an unsual worm-like mollusc in the class Solenogastres. It is almost exclusively found coiled around the stem of the rare hydroid *Lytocarpia myriophyllum* and has been recorded three times together with this hydroid from around Carna. ©George Brown



The stalked barnacle *Scalpellum scalpellum* on *Lytocarpia myriophyllum,* north Carna. ©Lin Baldock



The isopod *Astacilla longicornis* is often found associated with the Tall Seapen occurring in groups right at the tip of the seapen. ©George Brown



Left The isopod *Astacilla longicornis* at the tip of a Tall Seapen. ©George Brown Right: Polyps of the Tall Seapen with orange oocytes. ©George Brown



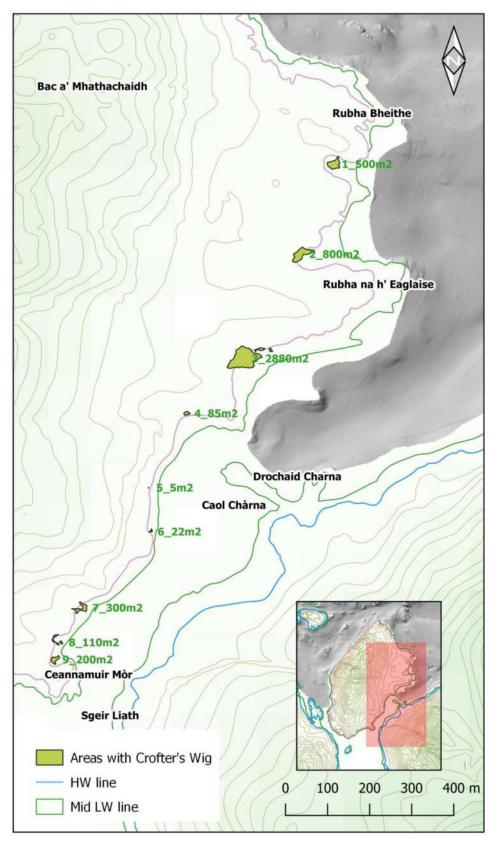
The pink speckled Cloak Anemone (*Adamsia palliata*) living commensally with its hermit crab *Pagurus prideauxi.* The right-hand image shows the anemone taking advantage of the water currents set up by the crab as it sifts through the sediment. Left: ©George Brown. Right: ©Richard Yorke.

### Intertidal survey of Sea Loch Egg Wrack (Ascophyllum nodosum f. mackayi)

The rare Sea Loch Egg Wrack was found at eight locations in very sheltered muddy bays on the east side of Carna between the northeastern most point at Rhubha Bheithe (Point of the Birches) and Ceannamuir Mòr (Big Headland) at the entrance to Loch Teacuis to the southeast. The patches ranged in size from less than 10m<sup>2</sup> to over 2,500m<sup>2</sup> with a total area for Carna as a whole of 4,900m<sup>2</sup> - just under half a hectare (one acre). Patches were located on the upper shore and when plotted in the GIS using boundary line data available from the Ordnance Survey some appear above the high water line (mean high water springs in Scotland). This is because this line is only a rough approximation to the level of mean high water springs and in the absence of an accurate local reference point does not provide an exact representation of this level. All patches of the wrack were well above the Extent of the Realm (EOR) line which is defined as the level of mean low water springs. In Europe this seaweed is known only from Britain and Ireland, there are also records from the east coast of North America.



Both forms of Egg Wrack shown at high water next to Carna Jetty. ©Lin Baldock



Distribution and patch size of Crofter's Wig (*Ascophyllum nodosum f. mackayi*) around Carna. Contains OS data © Crown copyright and database right 2021. Contains public sector information, licensed under the Open Government Licence v3.0, from the Maritime and Coastguard Agency. Not to be used for navigation.

Site	Area (m <sup>2</sup> )
1 Bay south of Rubha Bheithe	500
2 Bay north of Rubha na h-Eaglaise	800
3 Bay - Dailachreagain	2880
4 Bay south of Ceannamuir Beag	85
5 West shore of Caol Charna	5
6 West shore of Caol Charna	22
7 North of Ceannamuir Mòr	300
8 North of Ceannamuir Mòr	110
9 Bay north of Ceannamuir Mòr	200

Patch sizes of Crofter's Wig (*Ascophyllum nodosum f. mackayi*) around Carna. Site numbers cross reference with the map above.



Crofter's Wig on the beach at high tide next to Carna Jetty. ©Lin Baldock



Detail of Crofter's Wig growth form with the associated red seaweed Vertebrata lanosa. ©Richard Yorke



Patch 4 (behind the boulder) Crofter's Wig survey. ©Richard Yorke



Patch 5 Crofter's Wig survey. ©Richard Yorke



Patch 8 Crofter's Wig survey. ©Richard Yorke



Patch 9 Crofter's Wig survey (Patch 8 in the background). ©Richard Yorke

## **Eyelash Worm Collection**

Results of the analysis by Teresa Darbyshire of various collections of the Eyelash Worm *Myxicola* sp from around Britain have shown that the *Myxicola* species lacking black tips to the crown of tentacles is genetically and morhologically distinct from *Myxicola infundibuliformis* (which has black tips). Diver observations of the tube morphology in the field show that it too differs between the two species: that of the species without black tips remains as a gelatinous wobbly translucent tube extending about a centimetre above the sediment when the worm retracts when alarmed. By contrast the tube of *M. infundibuliformis* almost disappears into the sediment leaving virtually nothing above surface level when the worm disappears. A full morphological description of the species lacking black tips is currently in progress in part using material collected from around Carna. There are no confirmed records for *M. infundibuliformis* from sites around Carna while there are ten certain reports of the species lacking black tips to the tentacles from very soft muddy sediments, often with some small shell fragments.



Eyelash worm (*Myxicola* sp) in very soft, shell rich mud at 20m northeast point of Carna. Right hand image shows the tube after worm has contracted. ©George Brown

Colour varies slightly ranging from individuals with reddish orange tones to very pale, greyish cream with iridescent blue-green hints.



From Bo Crithean ©George Brown

## **Gallery of Marine Life Around Carna**

The following pages provide a gallery of marine life from sites around Carna.



Otter feeding among Egg Wrack. ©Richard Yorke



Angular Crab (Goneplax rhomboides) northeast Carna. ©George Brown

## A window on underwater life in the narrows of Caol Chàrna



Caol Chàrna with Drochaid Chàrna (Carna Bridge) jutting part way across the narrows. ©Lin Baldock



Waiting for slack water in the narrows of Caol Chàrna. ©Lucy Kay



Sunstar (Crossaster papposus) and Black Brittlestars (Ophiocomina nigra) Caol Chàrna ©Lin Baldock




Black Brittlestars (*Ophiocomina nigra*) and Dead Mens' Fingers (*Alcyonium digitatum*) Caol Chàrna ©Lin Baldock



Leopard-spotted Goby (*Thorogobius ephippiatus*) peering from its lair under a boulder encrusted with pink coralline algae. Caol Chàrna. ©Lin Baldock



Lobster (Homarus gammarus). ©Lin Baldock



Dead Mens' fingers (*Alcyonium digitatum*), an Edible Crab (*Cancer pagurus*) and a Sunstar (*Crossaster papposus*) at 25m on the tide swept northern tip of Carna. ©Richard Yorke

## Caolas Rahuaidh, the narrows leading into Loch Teacuis



A bed of Common Brittlestars (*Ophiothrix fragilis*) in Caolas Rahuaidh. ©Lucy Kay

Dead Mens' Fingers (*Alcyonium digitatum*) on smooth, water worn bedrock in Caolas Rahuaidh. ©Lucy Kay





Left: Edible Crab (*Cancer pagurus*). Right: A nudibranch *Cadlina laevis* Caolas Rahuaidh. ©George Brown



Horse Mussel (*Modiolus* sp) in Caolas Rahuaidh. ©George Brown



Sea Stickleback (Spinachia spinachia) ©George Brown



Left: Butterfish (Pholis gunnellus)

**Below**: Eckströms Topknot (*Zeugopterus regius*)

Both images ©George Brown





Carna House and Carna Cottage nestled in the shelter below Cruachan Chàrna ©Lin Baldock

# Acknowledgements

We are extremely grateful to **Andy Jackson** and staff who welcomed us to the Isle of Carna and Carna Cottage. They did a huge amount to facilitate the logistics of getting to and from the island with all the equipment involved in a dive survey. Provision of boats and compressor (often at the end of a long working day) were an essential part of the smooth running of the surveys for which we are particularly appreciative.

**Owen Paisley,** coordinator for Seasearch West Scotland, was most helpful providing information for dive planning and pointing us towards potentially interesting survey sites.

**Dawn Watson** had the unenviable task of entering our data deciphered from hastily scribbled survey forms into the national Seasearch database. Thank you!

**The Divers**: Richard Yorke (group organiser), George Brown, Lucy Kay and Lin Baldock carried out the October dive surveys in 2018, 2019, 2021 and 2022. Jon Bass helped fetch and carry, and provided light beacons for late returns to the jetty at the end of the diving day.

Other divers who contributed to the Seasearch records of marine life around Carna.

	Joanne	Beaton	Des	Kay*
	John	Beaton	Flora	Kent
	Caroline	Bishop*	Ellen	Last
	Steve	Bishop*	lan	Lowther*
	Michael	Child	Jill	Mellink Davidson*
	Trevor	Davies	John	Rees
	Sean	Gallagher	Andrew	Shipley*
	John	Harris*	Susan	Shipley*
	Rebecca	Hills*	Kieran	Tulbure
	Lisa	Kamphausen	Mike	Verner*
*Memb	ers of Bingl	nam Sub Aqua Club		

Image copyright is retained by the photographers.

## References

Mercer, T., Howson, C.M. & Moore, J.J. (2007). *Site Condition Monitoring: Loch Sunart marine SAC and SSSI. Scottish Natural Heritage Commissioned Report No. 286 (ROAME No. RO6AC701)*, pp. 347, Scottish Natural Heritage.

Paisley, O. (2018). Carna 2018 Report, pp. 15, Seasearch West of Scotland.



Panorama east Carna looking up Loch Sunart: Rubha Bheithe to Rubha na h-Eaglaise at low tide. ©Richard Yorke

## Appendix 1 List of taxa recorded from waters around Carna

Taxon	Common name	Taxon	Common name
Protozoa		Virgularia mirabilis	Slender Sepen
Toxisarcon alba	Foraminifera	Abietinaria abietina	A hydroid
		<i>Aglaophenia</i> sp	A hydroid
Sponges		Aglaophenia tubulifera	A hydroid
Clathrina lacunosa		Amphisbetia operculata	A hydroid
<i>Leucosolenia</i> sp	Organ Pipe Sponge	Antennella secundaria	A hydroid
Amphilectus fucorum	Carrot Sponge	Ectopleura larynx	A hydroid
Aplysilla sulfurea		<i>Eudendrium</i> sp	A hydroid
Axinella infundibuliformis	Prawn Cracker Sponge	<i>Halecium</i> sp	A hydroid
Cliona celata	Boring Sponge	Halecium beanii	A hydroid
Cliona celata (boring form)		Halecium halecinum	A hydroid
Dysidea fragilis	Goosebump Sponge	Halecium muricatum	A hydroid
Halichondria sp		Halopteris catharina	A hydroid
Halichondria (Halichondria) panicea	Breadcrumb Sponge	<i>Hydractinia</i> sp	Hermit Crab Fur
Haliclona sp		Hydrallmania falcata	Helter Skelter Hydroid
Haliclona (Haliclona) urceolus	5	Hydrozoa	
Haliclona (Rhizoniera) viscos	a	<i>Kirchenpaueria</i> sp	A hydroid
Hymedesmia (Hymedesmia)	paupertas	Lytocarpia myriophyllum	A hydroid
Myxilla (Myxilla) incrustans		Nemertesia antennina	Antenna Hydroid
<i>Stelligera</i> sp		Nemertesia ramosa	Branched Antenna Hydroid
Suberites		Obelia geniculata	Kelp Fur
<i>Suberites</i> (on hermit crab shell)		Plumularia setacea	A hydroid
Suberites (on Queen Scallop)	)	Plumulariidae	A hydroid
Suberites carnosus		Rhizocaulus verticillatus	A hydroid
Suberites ficus	Sea Orange	Schizotricha frutescens	A hydroid
Porifera		<i>Sertularella</i> sp	A hydroid
Porifera indet crusts		Sertularella gayi	A hydroid
		Sertularia argentea	A hydroid
Cnidaria		Tubularia indivisa	Oaten Pipe Hydroid
Adamsia palliata	Cloak Anemone	Aurelia aurita	Moon Jellyfish
Alcyonium digitatum	Dead Mens' Fingers	Aurelia aurita (Scyphistomae)	Moon Jellyfish
· •	v		

Alcyonium glomeratum Anemonia viridis Bolocera tuediae Capnea sanguinea Caryophyllia (Caryophyllia) smithii Cerianthus lloydii Corynactis viridis Cylista sp Cylista elegans Cylista lacerata Cylista troglodytes Edwardsia claparedii Epizoanthus couchii Funiculina quadrangularis Gonactinia prolifera Hormathia coronata Metridium dianthus Pachycerianthus multiplicatus Pennatula phosphorea Protanthea simplex Swiftia pallida Urticina eques

Urticina felina

Red Fingers Snakelocks Anemone Deeplet Anemone Imperial Anemone Devonshire Cup Coral **Burrowing Anemone** Jewel Anemone

**Elegant Anemone** 

Sandy Creeplet Tall Sea Pen

Plumose Anemone **Fireworks Anemone** Phosphorescent Seapen Sea Loch Anemone Northern Seafan Horseman Anemone Dahlia Anemone

Nemertea *Tubulanus* sp Tubulanus annulatus Lineus sp Lineus longissimus

Cyanea capillata

Rhizostoma pulmo

Echiura

Amalosoma eddystonense

#### Polychaetes

Aphrodita aculeata Arenicola sp (casts) Branchiomma bombyx Chaetopterus sp (tubes) Chone sp Lanice conchilega Myxicola cf sarsi Polychaeta Protula tubularia Sabella pavonina Sabellidae

bid Lion's Mane Jellyfish Barrel Jellyfish

Football Jersey Worm Football Jersey Worm Bootlace Worm Bootlace Worm

Spoon Worm

Sea Mouse Lugworm

Parchment Worm

Sandmason Worm Eyelash Worm

Red Spotted Horseshoe Worm Peacock Worm

#### Taxon

Serpula vermicularis Serpulidae Spirobranchus sp Spirorbinae Terebellidae

## Crustacea

Adna anglica Cirripedia Sacculina carcini Scalpellum scalpellum Amphipoda (tubes) Anapagurus sp Astacilla longicornis Cancer pagurus Caprellidae Carcinus maenas Crangon sp Crangon crangon Diogenes pugilator *Ebalia* sp Eualus sp Galathea sp Galathea intermedia Galathea squamifera Galathea strigosa Goneplax rhomboides Hippolyte varians Homarus gammarus Hyas sp Hyas araneus Inachus sp Inachus dorsettensis Inachus phalangium Iphimedia obesa Liocarcinus depurator Liocarcinus pusillus Macropodia sp Munida rugosa Necora puber Nephrops norvegicus Paguridae Pagurus sp Pagurus bernhardus Pagurus cuanensis Pagurus prideaux Palaemon serratus Pandalus montagui Pisidia longicornis Portumnus latipes

## Molluscs Bivalves

Aequipecten opercularis

**Common name** Organ Pipe Worm

Keel worm Spiral worm

Cup Coral Barnacle Barnacle Parasitic Barnacle Stalked Barnacle

Hermit crab An isopod Edible Crab Skeleton Shrimp Shore Crab Brown Shrimp Brown Shrimp Roux's Hermit Crab Nut Crab Shrimp Squat Lobster Squat Lobster Squat Lobster Squat Lobster Angular Crab Chameleon Prawn Lobster A spider crab A spider crab A spider crab Scorpion Spider Crab Leach's Spider Crab An isopod Harbour crab Long-legged Spider

Crab Long-clawed Squat Lobster Velvet Swimmong Crab Norway Lobster Hermit crab Hermit crab Common Hermit Crab Hermit crab Anemone hermit crab Common Prawn Pink Shrimp Long-clawed Porcelain Crab A crab

Queen Scallop

### Taxon

Anomiidae Arctica islandica Bivalvia (siphons) Chlamys sp Dosinia sp Glossus humanus Limaria hians Mimachlamys varia nivea Modiolus modiolus Mytilus edulis Ostrea edulis Pecten maximus Venus casina

#### Cephalopoda

Eledone cirrhosa Sepiola sp Sepiola atlantica Rossia sp

## Gastropods

Acanthodoris sp Adalaria loveni Adalaria proxima Aeolidia sp Amphorina farrani Aplysia punctata Buccinum undatum Calliostoma zizyphinum Elysia viridis Cadlina laevis Cuthona nana Doris pseudoargus Doto hystrix Doto sp Duvaucelia plebeia Eubranchus farrani Eubranchus sp Eubranchus tricolor Facelina bostoniensis Fjordia chriskaugei Fjordia sp Flabellina browni Flabellina pedata Flabellina pellucida Flabellina sp Jorunna tomentosa Limacia clavigera Onchidoris bilamellata Polvcera faeroensis Gibbula sp Gibbula magus Littorina sp

#### Common name

Saddle Oyster Ocean Quahog, Islandic Cyprine

#### A scallop

Heart Cockle Flame Shell A scallop Horse Mussel Edible Mussel European Oyster King Scallop

Curled Octopus

Little Cuttle Bob-tailed squid

A nudibranch A nudibranch A nudibranch A nudibranch A nudibranch Sea Hare Common Whelk Painted Top Shell Solar-powered Sea Slug A nudibranch Top Shelll Turban Top Shell Winkle

Taxon Littorina littorea Nucella lapillus Patella pellucida Patella vulgata Philine quadripartita Pleurobranchus membranaceus Polycera quadrilineata Steromphala cineraria Tectura virginea Tricolia pullus Tritia sp *Trivia* sp Trivia arctica Trivia monacha Turritellinella tricarinata Leptochiton asellus Polyplacophora Tonicella marmorea Rhopalomenia aglaopheniae

#### Brachiopods

Novocrania anomala

## Bryozoa

Bicellariella ciliata Bryozoa indet crusts Bugula sp Candidae Cellaria sp Cradoscrupocellaria sp Electra pilosa Membranipora membranacea Omalosecosa ramulosa Parasmittina trispinosa Securiflustra securifrons Crisia sp Crisia eburnea Crisiidae Exidmonea atlantica

#### Starfish

Anseropoda placenta Asterias rubens Astropecten irregularis Crossaster papposus Henricia sp Luidia ciliaris Marthasterias glacialis Porania (Porania) pulvillus Solaster endeca Antedon sp Antedon bifida Antedon petasus Common name Common Winkle Dog Whelk Blue-rayed Limpet Lobe Shell

Grey Top Shelll White Tortoiseshell Limpet Pheasant Shell Netted Dog Whelk Cowrie Arctic Cowrie European Cowrie Tower Shell A chiton A chiton Mottled Red Mail Shell Solenogastres

Lamp Shell

Spiral Bryozoan

Frosty Sea Mat Sea Mat Branching bryozoan Encrusting bryozoan Hornwrack White clawed Sea Moss White Clawed Sea Moss White Clawed Sea Moss White Palm Bryozoan

Goosefoot Starfish Common starfish Sand Star Common Sunstar Bloody Henry Seven-armed Starfish Spiny Starfish Red Cushion Star Purple Sunstar Featherstar Common Featherstar Featherstar Taxon Leptometra celtica

Sea Urchins Echinus esculentus Psammechinus miliaris

#### Holothurians

Aslia lefevrei Neopentadactyla mixta Ocnus sp Ocnus planci Pawsonia saxicola

#### Brittle stars

Amphipholis squamata Amphiuridae (burrowing) Ophiocomina nigra Ophiopholis aculeata Ophiothrix fragilis Ophiura sp Ophiura albida Ophiura ophiura

#### Tunicates

Ascidia conchilega Ascidia mentula Ascidia virginea Ascidiella sp Ascidiella aspersa Ascidiella scabra Boltenia echinata Botryllus schlosseri Ciona intestinalis Clavelina lepadiformis Corella parallelogramma Dendrodoa sp Dendrodoa grossularia Diazona violacea Didemnidae Didemnum maculosum Diplosoma sp Diplosoma spongiforme Lissoclinum perforatum Microcosmus claudicans Molgula oculata Polycarpa sp Polycarpa errans Polycarpa pomaria Polycarpa scuba Pyura microcosmus Pyura squamulosa

Common name Celtic Featherstar

## Common Sea Urchin Green Sea Urchin

Sea cucmbers Crevice Sea Cucumber Gravel Sea Cucumber

Crevice Sea Cucumber

Black Brittlestar Crevice Brittlestar Common Brittlestar Sand Brittlestar Sand Brittlestar Sand Brittlestar

Sea squirts

#### Fluted Sea Squirt

Cactus Sea Squirt Star Sea Squirt Yellow-ringed Sea Squirt Light Bulb Sea Squirt Gas Mantle Sea Squirt

Football Sea Squirt

#### Taxon

Cartilaginous fish Dipturus intermedius (juvenile) Raja clavata Raja clavata (egg) Scyliorhinus canicula Scyliorhinus stellaris

#### Bony fish

Ammodytidae Aphia minuta Buenia jeffreysii Callionymus sp Callionymus lyra Callionymus maculatus Callionymus reticulatus Centrolabrus exoletus Chirolophis ascanii Ctenolabrus rupestris Cyclopterus lumpus Diplecogaster bimaculata Eutrigla gurnardus Gadidae Gadus morhua Gobius niger Labrus bergylta Labrus mixtus Lebetus guilleti Lebetus scorpioides Lesueurigobius friesii Limanda limanda Myoxocephalus scorpius Pholis gunnellus Pleuronectes platessa Pleuronectidae Pollachius pollachius Pollachius virens Pomatoschistus flavescens Pomatoschistus sp Pomatoschistus norvegicus Pomatoschistus pictus Spinachia spinachia Symphodus melops Syngnathus acus Taurulus bubalis Thorogobius ephippiatus Trisopterus luscus Trisopterus minutus Zeugopterus regius Zeugopterus norvegicus

#### Common name

Flapper Skate Thornback Skate

Lesser Spotted Catshark Nursehound

Sand Eel Transparent Goby Jeffreys's Goby Dragonet Common Dragonet Spotted Dragonet Reticulated Dragonet Rock Cook Yarrell's Blenny Goldsinny Lumpsucker Two-spotted Clingfish Grey Gurnard

Cod Black Goby Ballan Wrasse Cuckoo Wrasse Guillet's Goby **Diminutive Goby** Fries's Goby Dab Short-spined Sea Scorpion Butterfish Plaice

Pollack Saithe Two-spotted Goby Sand Goby Norway Goby Panted Goby Sea Stickleback Corkwing Wrasse Greater Pipefish Long-spined Sea Scorpion Leopard Spotted Goby Bib Poor Cod Ecktröm's Topknot Norwegian Topknot

Taxon Ascophyllum nodosum f. mackayi Asperococcus bullosus Chorda filum Desmarestia viridis Fucus serratus Fucus spiralis Fucus vesiculosus Halidrys siliquosa Himanthalia elongata Laminaria sp Laminaria digitata Laminaria hyperborea Laminariales Pelvetia canaliculata Saccharina latissima

#### Chlorophyceae

Saccorhiza polyschides

Bryopsis sp Chaetomorpha Ulva sp Ulva lactuca

### Red algae

Bonnemaisonia Bonnemaisonia hamifera (Trailiella phase) Metacallophyllis laciniata Corallina officinalis Corallinaceae (crust) Cryptopleura ramosa Dasysiphonia japonica Delesseria sanguinea Dilsea carnosa Gracilariopsis longissima Heterosiphonia plumosa Hypoglossum hypoglossoides Maerl indet Odonthalia dentata Palmaria palmata Phycodrys rubens Phyllophora crispa Plocamium aggregate Pterothamnion plumula Ptilota gunneri Rhodymenia pseudopalmata Scinaia furcellata Symphyocladia parasitica Vertebrata lanosa

#### Common name

Crofter's Wia Fat Sausage Weed Mermaid's Tresses Desmarest's Green Weed Serrated Wrack Spiral Wrack Bladder Wrack Sea Oak Thong Weed Kelp Oar Weed Forest Kelp Channel Wrack

Sugar Kelp Furbellows

Mossy Feather Weed Sea Lettuce

Bonnemaison's Hook Weed Beautiful Fan Weed Common Coral Weed

Fine-veined Crinkle Weed Siphoned Japan Weed Sea Beech Red Rags A Wart Weed Siphoned Feather Weed Under Tongue Weed

Northern Tooth Weed Dulse Sea Oak Sandy Leaf Barer Comb Weed Bushy Feather Weed Feathered Wing Weed Rosy Fan Weed Scinà's Weed Parasitic Winged Weed Wrack Siphon Weed

Brown algae

Aglaozonia (asexual Cutleria) Ascophyllum nodosum

Egg Wrack

## Appendix 2 List of biotopes recorded from around Carna

Full details of each of these habitats (biotopes) can be found here https://mhc.jncc.gov.uk/

Biotope Code	Biotope Description	Count
IR.FIR.IFou	Infralittoral fouling seaweed communities	3
IR.LIR.K	Silted kelp communities (sheltered infralittoral rock)	4
IR.LIR.K.LhypLsac.Ft	Mixed Laminaria hyperborea and Laminaria saccharina forest on sheltered upper infralittoral rock	5
IR.LIR.K.Lsac	Laminaria saccharina on very sheltered infralittoral rock	2
IR.LIR.K.Lsac.Ft	Laminaria saccharina forest on very sheltered upper infralittoral rock	5
IR.LIR.K.Lsac.Pk	Laminaria saccharina park on very sheltered lower infralittoral rock	2
IR.LIR.Lag.FChoG	Mixed fucoids, Chorda filum and green seaweeds on reduced salinity infralittoral rock	2
IR.MIR.KR	Kelp and red seaweeds (moderate energy infralittoral rock)	4
IR.MIR.KR.Ldig	Laminaria digitata on moderately exposed sublittoral fringe rock	1
IR.MIR.KR.Lhyp.Ft	<i>Laminaria hyperborea</i> forest and foliose red seaweeds on moderately exposed upper infralittoral rock	3
IR.MIR.KR.Lhyp.GzFt	Grazed Laminaria hyperborea forest with coralline crusts on upper infralittoral rock	4
IR.MIR.KR.Lhyp.GzPk	Grazed Laminaria hyperborea park with coralline crusts on lower infralittoral rock	3
IR.MIR.KR.LhypT	Laminaria hyperborea on tide-swept, infralittoral rock	3
IR.MIR.KR.LhypT.Ft	<i>Laminaria hyperborea</i> forest, foliose red seaweeds and a diverse fauna on tide-swept upper infralittoral rock	1
IR.MIR.KR.LhypTX	Laminaria hyperborea on tide-swept infralittoral mixed substrata	2
IR.MIR.KR.LhypTX.Ft	Laminaria hyperborea forest and foliose red seaweeds on tide-swept upper infralittoral mixed substrata	1
IR.MIR.KR.LhypTX.Pk	Laminaria hyperborea park and foliose red seaweeds on tide-swept lower infralittoral mixed substrata	1
IR.MIR.KR.LhypVt	Laminaria hyperborea on moderately exposed vertical rock.	2
IR.MIR.KT.XKTX	Mixed kelp and red seaweeds on infralittoral boulders, cobbles and gravel in tidal rapids	4
CR.LCR.BrAs	Brachiopod and ascidian communities	1
CR.LCR.BrAs.AmenCio	Solitary ascidians, including Ascidia mentula and Ciona intestinalis, on wave-sheltered circalittoral rock	8
CR.LCR.BrAs.AmenCio.Ant	Solitary ascidians, including Ascidia mentula and Ciona intestinalis, with Antedon spp. on wave- sheltered circalittoral rock	8

Biotope Code	Biotope Description	Count
CR.LCR.BrAs.AmenCio.Bri	Dense brittlestars with sparse Ascidia mentula and Ciona intestinalis on sheltered circalittoral mixed substrata	1
CR.LCR.BrAs.AntAsH		3
	Antedon spp., solitary ascidians and fine hydroids on sheltered circalittoral rock	3
CR.LCR.BrAs.NeoPro	Neocrania anomala and Protanthea simplex on sheltered circalittoral rock	
CR.LCR.BrAs.NeoPro.FS	Neocrania anomala and Protanthea simplex on very wave-sheltered circalittoral rock	2
CR.MCR	Moderate energy circalittoral rock	1
CR.MCR.EcCr	Echinoderms and crustose communities	3
CR.MCR.EcCr.AdigVt	Alcyonium digitatum and faunal crust communities on vertical circalittoral bedrock	7
CR.MCR.EcCr.CarSwi.Aglo	Caryophyllia smithii, Swiftia pallida and Alcyonium glomeratum on wave-sheltered circalittoral rock	6
CR.MCR.EcCr.FaAlCr.Adig	Alcyonium digitatum, Pomatoceros triqueter, algal and bryozoan crusts on wave-exposed circalittoral rock	1
CR.MCR.EcCr.FaAlCr.Bri	Brittlestars on faunal and algal encrusted exposed to moderately wave-exposed circalittoral rock	1
CR.MCR.EcCr.FaAlCr.Car	Caryophyllia smithii with faunal and algal crusts on moderately wave-exposed circalittoral rock	2
CR.MCR.EcCr.FaAlCr.Pom	Faunal and algal crusts with <i>Pomatoceros triqueter</i> and sparse <i>Alcyonium digitatum</i> on exposed to moderately wave-exposed circalittoral rock	1
CR.MCR.EcCr.FaAlCr.Sec	Alcyonium digitatum with Securiflustra securifrons on tide-swept moderately wave-exposed circalittoral rock	2
CR.FCR.Cv.SpCup	Sponges, cup corals and anthozoans on shaded or overhanging circalittoral rock	1
CR.FCR.FouFa	Circalittoral fouling faunal communities	3
CR.FCR.FouFa.Aasp	Ascidiella aspersa on circalittoral artificial substrata	1
CR.HCR.XFa	Mixed faunal turf communities	1
LR.LLR.F	Fucoids on sheltered marine shores	1
LR.LLR.FVS.AscVS	Ascophyllum nodosum and Fucus vesiculosus on variable salinity mid eulittoral rock	1
LR.LLR.FVS.Ascmac	Ascophyllum nodosum ecad mackaii beds on extremely sheltered mid eulittoral mixed substrata	9
SS	Sublittoral sediment	1
SS.SBR.SMus	Sublittoral mussel beds (on sublittoral sediment)	2
SS.SCS.CCS	Circalittoral coarse sediment	6
SS.SMp	Sublittoral macrophyte-dominated communities on sediments	2
SS.SMp.KSwSS	Kelp and seaweed communities on sublittoral sediment	5
SS.SMp.KSwSS.LsacCho	Laminaria saccharina and Chorda filum on sheltered upper infralittoral muddy sediment	11

Biotope Code	Biotope Description	Count
SS.SMp.KSwSS.Pcri	Loose-lying mats of Phyllophora crispa on infralittoral muddy sediment	2
SS.SMp.KSwSS.Tra	Mats of <i>Trailliella</i> on infralittoral muddy gravel	7
SS.SMp.Mrl	Maerl beds	2
SS.SMu	Sublittoral cohesive mud and sandy mud communities	1
SS.SMu.CFiMu	Circalittoral fine mud	7
SS.SMu.CFiMu.SpnMeg	Seapens and burrowing megafauna in circalittoral fine mud	3
SS.SMu.CFiMu.SpnMeg.Fun	Seapens, including <i>Funiculina quadrangularis</i> , and burrowing megafauna in undisturbed circalittoral fine mud	15
SS.SMu.CSaMu	Circalittoral sandy mud	3
SS.SMu.CSaMu.VirOphPmax	Virgularia mirabilis and Ophiura spp. with Pecten maximus on circalittoral sandy or shelly mud	3
SS.SMu.CSaMu.VirOphPmax.HAs	Virgularia mirabilis and Ophiura spp. with Pecten maximus, hydroids and ascidians on circalittoral sandy or shelly mud with stones	18
SS.SMu.IFiMu	Infralittoral fine mud	1
SS.SMu.IFiMu.PhiVir	Philine aperta and Virgularia mirabilis in soft stable infralittoral mud	2
SS.SMu.ISaMu	Infralittoral sandy mud	1
SS.SMx	Sublittoral mixed sediment	1
SS.SMx.CMx	Circalittoral mixed sediment	14
SS.SMx.CMx.ClloMx	Cerianthus Iloydii and other burrowing anemones in circalittoral muddy mixed sediment	11
SS.SMx.CMx.ClloMx.Nem	Cerianthus Iloydii with Nemertesia spp. and other hydroids in circalittoral muddy mixed sediment	10
SS.SMx.CMx.OphMx	Ophiothrix fragilis and/or Ophiocomina nigra brittlestar beds on sublittoral mixed sediment	18
SS.SMx.IMx	Infralittoral mixed sediment	3
SS.SMx.IMx.Lim	Limaria hians beds in tide-swept sublittoral muddy mixed sediment	7
SS.SSa.CMuSa	Circalittoral muddy sand	1
SS.SSa.IMuSa	Infralittoral muddy sand	1















